1075 Tillicum Road

Rezoning Application

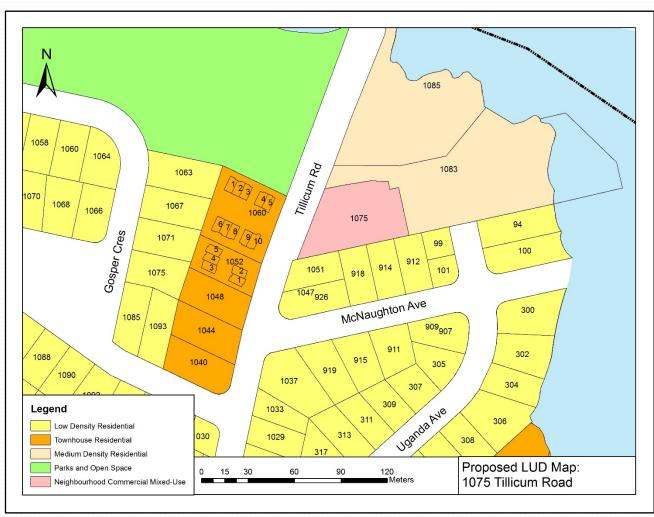


1. Site Location





2. OCP Proposed Land Use Designation



Proposed Land Use Designation

Neighbourhood Commercial Mixed-Use

Proposed Height:

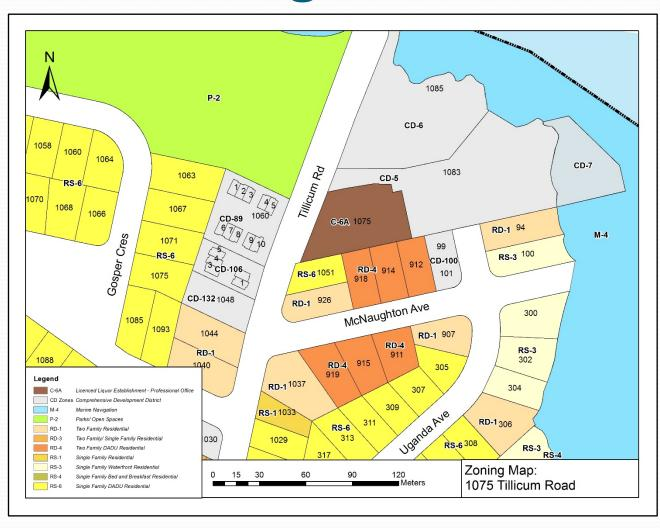
21.7 metres / 6 Storeys

Proposed FAR:

2.39



3. Rezoning to CD No. 147



Existing Zoning

C-6A

Proposed Zoning:

CD No. 147



4. Zoning Regulations - Density




- 99 residential units
- Commercial unit (minimum area of 160 m²)
- Floor Area Ratio of 2.39



5. Density Bonus Amenity

 Contribution towards active transportation improvements along Tillicum Road





6. Zoning Regulations - Lot Coverage



Lot Coverage: 48%

Parkade Lot Coverage: 82%



7. Zoning Regulations - Setbacks





8. Zoning Regulations - Height





9. Zoning Regulations - Parking



- 89 parking spaces
 - Includes 5 visitor/commercial spaces
 - Includes 1 dedicated carshare space
 - 83 residential parking spaces for 99 residential units
- 100 bicycle parking

